
5.20.1.1

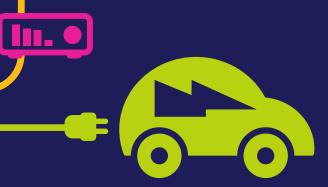
Indicative Development Locations of Wylfa Newydd Power Station Developments Chapter 20 – Figure 1

National Grid (North Wales Connection Project)

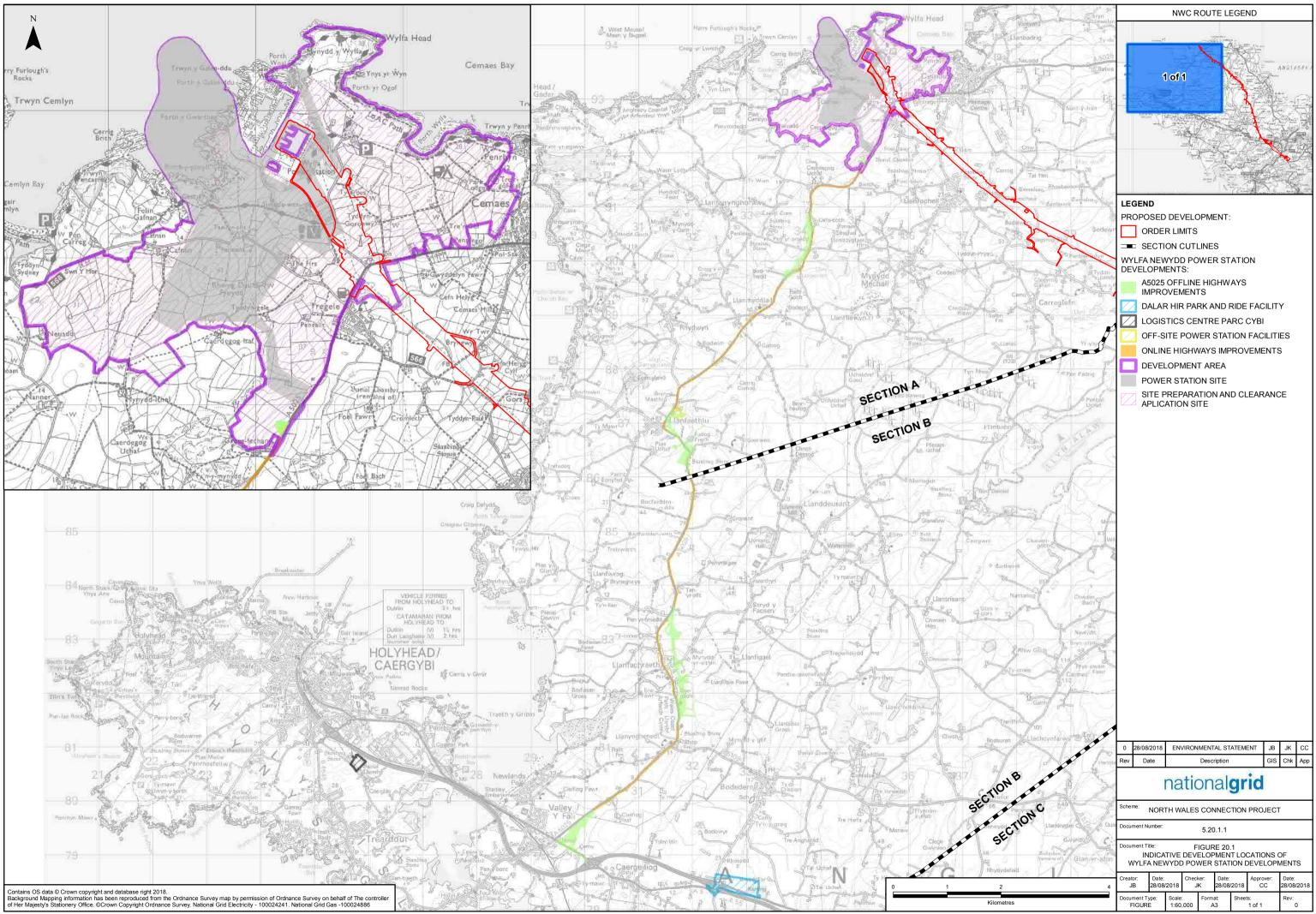
Regulation 5(2)(a) including (l) and (m) of the Infrastructure Planning (Applications: Prescribed Forms and Procedure) Regulations 2009

nationalgrid





September 2018



Document Path: \\Ukmcr1fp002\ukmcr1fp002\ukmcr1fp002-v1ie\Proposal\3512\North Wales Connection - NG\GIS\02 Maps\All Disciplines_Environmental Statement Figures\ALL_20-1_INTERPROJECT_HORIZON_KeyPlan_20180828_JF.mxd